NW Pettygrove Neighborhood Greenway and NW In Motion



Spring 2022 Update and Listening Session



Liz Rickles

PBOT Capital Project Manager small scale capital projects – typically installed by PBOT's Maintenance Operations group elisabeth.rickles@portlandoregon.gov

Scott Cohen

Neighborhood Greenway Program Coordinator
Greenways are low-traffic and low-speed streets
where we give priority to people walking,
bicycling, and rolling
scott.cohen@portlandoregon.gov



Pettygrove Neighborhood Greenway Project

www.Portland.gov/transportation/pettygrove



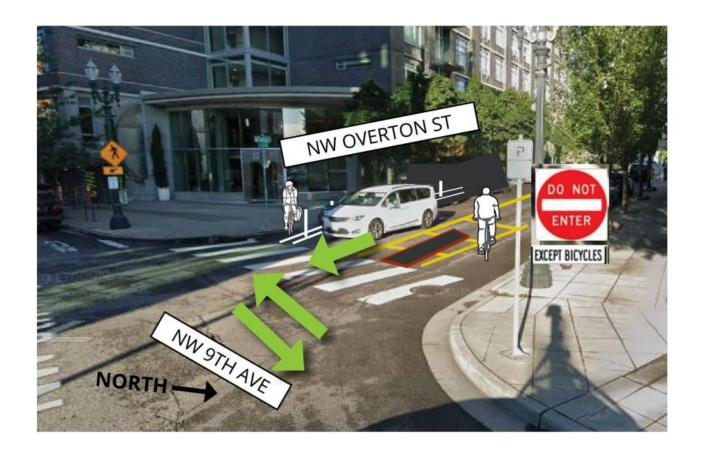
Pettygrove Neighborhood Greenway Project

- Why this project
- When will the project construct/what's next (2022)
- What to expect: Non-permanent materials. Vehicle volume data collection approx. 6 months after install.
- I will next walk through each traffic pattern change.

1) NW 9th and Overton Traffic Pattern Change



1) NW 9th and Overton Traffic Pattern Change

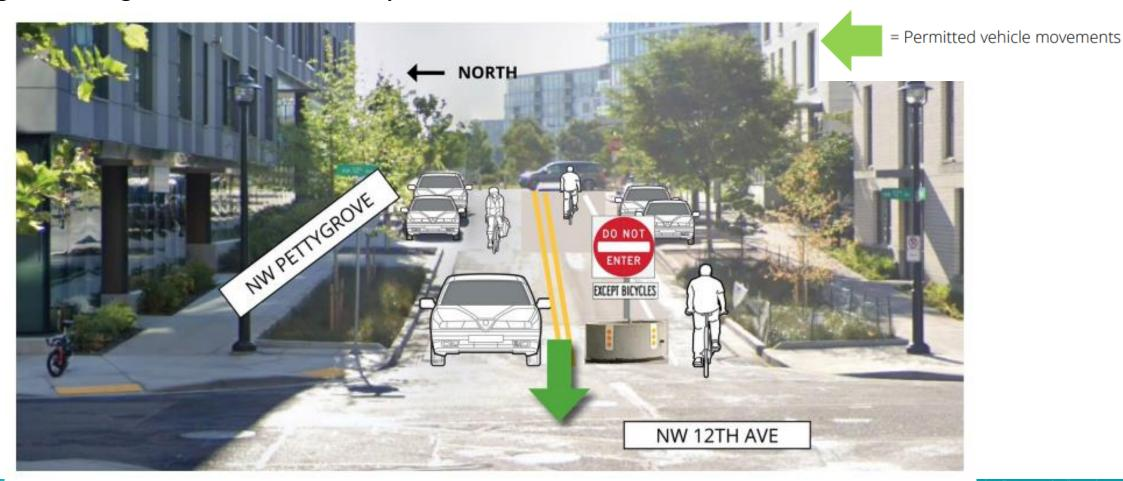




Prevents westbound vehicle turns onto NW Overton at NW 9th.

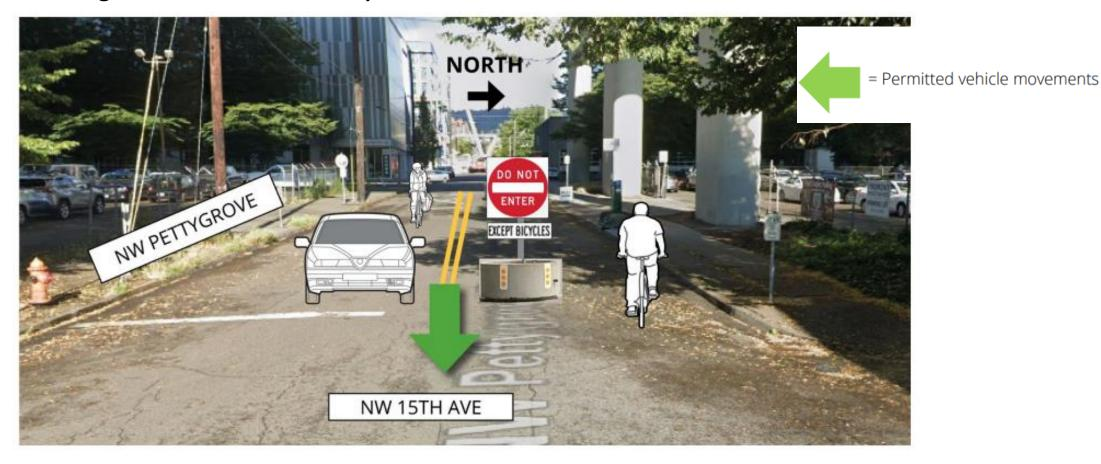
2) NW Pettygrove between 11th and 12th avenues

One-way westbound only auto travel between NW 11th and 12th avenues on the NW Pettygrove Neighborhood Greenway



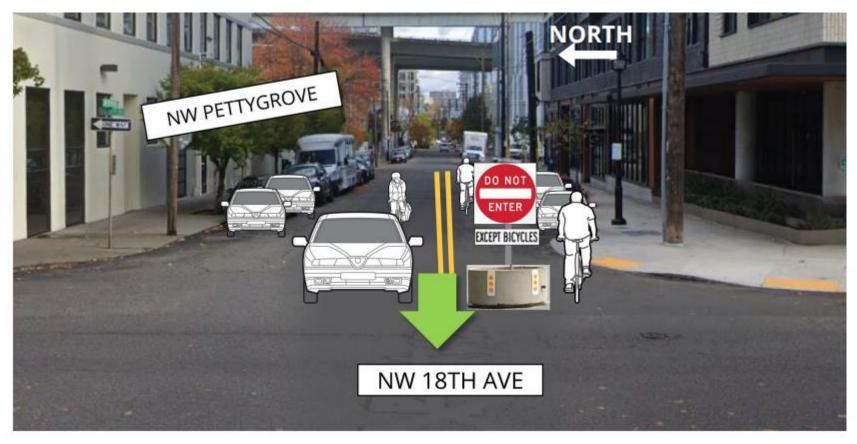
3) NW Pettygrove between 15th and 16th avenues


One-way eastbound only auto travel between NW 15th and 16th avenues on the NW Pettygrove Neighborhood Greenway



4) NW Pettygrove between 17th and 18th avenues

One-way westbound only auto travel between NW 17th and 18th avenues on the NW Pettygrove Neighborhood Greenway





*final design does not require a planter

View the implementation update at www.Portland.gov/NWIM

 Includes a snapshot of the projects that are already on the ground and a preview of what to expect over the next year.

The Northwest in Motion Plan recommends two main types of projects for implementation:

- Neighborhood Greenways are calm and quiet local streets that are designed to be great routes for walking and biking, forming a network that reaches all parts of the district.
- Corridor Improvements are projects that include enhanced crossings, safety improvements at signals, transit spot improvements, and other investments to make Northwest's busier streets safer and more efficient.







Corridor Improvements

CI.1	NW 25 th Ave / NW Westover St	New pedestrian crossings and speed bumps were added to these streets to help reduce speeds and improve pedestrian safety. An interim <i>paint and post</i> redesign of the irregular intersection at NW Johnson and NW 25 th Ave was piloted during the past year and what we have learned will inform a future permanent redesign.
CI. 2	NW 23 rd Ave	A signal modification was completed at the busy intersection of NW 23 rd Ave and W Burnside St to improve the speed and reliability of Line 15 and Line 20 bus service.
CI.3	NW 18 th Ave / NW 19 th Ave	Crossing improvements and new bus platforms designed to reduce bike/bus conflicts and improve the performance of Line 24 bus were added at stops near NW Flanders St. Multiple paint and post curb extensions were also completed along this corridor to improve pedestrian safety. These interim treatments included creative decorative murals designed and implemented by community members.
CI.4	NW Everett St / NW Glisan St	Crossing improvements, signal improvements, and transit priority treatments at the Everett/21 st and Glisan/21 st signalized intersections to improve operations of Line 77 were completed on these two busy parallel corridors.

Neighborhood Greenways

NG.1	NW Johnson St	NW Johnson St was completely redesigned and upgraded through Northwest in Motion. PBOT added new speed bumps, improved crossings of busy streets, and installed multiple traffic diverters to reduce speeds and volumes. The project also included several improved crossings along NW Kearney St to mitigate for anticipated traffic volume increases.
NG.2	NW Marshall St	The neighborhood greenway on NW Marshall St was upgraded and extended deeper into Northwest through the addition of sharrows and signage, new speed bumps, improved crossings of busy streets, and a traffic diverter at NW 15 th Ave.
NG.5	NW 24 th Ave	The neighborhood greenway on NW 24 th Ave was upgraded with improved crossings and speed bumps along the entire corridor. A new traffic diverter was installed at NW 24 th and Flanders to reduce speeds and volumes.

Project Evaluation & Refinements

 NW Johnson Neighborhood Greenway: The current placement of diverters at 12th Ave and 14th Ave has led to 13th Ave being the only route into the area, which has become an issue for small businesses during temporary traffic closures on 13th Ave. In response, we plan to relocate the traffic diverter at 12th Ave to 11th Ave to reduce pressure on 13th Ave to serve motor vehicle access.

Coming in 2022 and 2023

NEW NW Vaughn St Corridor Improvements: A new median crossing at NW 24th Ave will improve crossing safety for people walking and biking, and bike lane enhancements along Vaughn St will help improve bicycle safety. The Vaughn St to 23rd Ave right-turn lane will also be extended back to 24th Ave to help the Line 15 and Line 77 buses get past the freeway-bound traffic queue.

▶ View the NW Vaughn Corridor Improvement Project Recommended Concept from Northwest in Motion (10.09 Mb)

Upgrades and Changes to Existing Neighborhood Greenways

- NW Johnson St: We will relocate the traffic diverter at NW 12th Ave to NW 11th Ave to improve business access and support a more pedestrian-oriented NW 13th Ave. The abandoned rails will also be removed at NW 15th Ave to improve bicyclist safety and comfort.
- NW 24th Ave: We will be adding a new median island and traffic diverter at NW 24th Ave & Vaughn St as part of the NW Vaughn Corridor Improvement Project. This treatment will also benefit the NW 24th Ave Neighborhood Greenway by lowering traffic volumes and improving access to the industrial areas to the north.

Additional Northwest in Motion Transportation Investments coming soon:

- Permanent crossing improvements at 22nd/Everett, 23rd/Westover, 25th/Quimby, 26th/Vaughn, and 25th/Westover/Johnson.
- New speed bumps on Thurman St from 27th Ave to Balch Creek Bridge to address very high measured traffic speeds.
- New modular bus platforms on 18th and 19th Ave at Marshall St (pending evaluation results).
- New bus stop curb extensions on Everett St and Glisan St at 14th Ave to improve reliability and accessibility for the Line 77.
- Additional decorative paint and post curb extensions along 23rd Ave and 25th Ave.
- New speed bumps on NW Couch St and NW Davis St between 16th Ave and 19th Ave to mitigate traffic impacts related to the NW Flanders St neighborhood greenway diverters.



Questions and Comments

