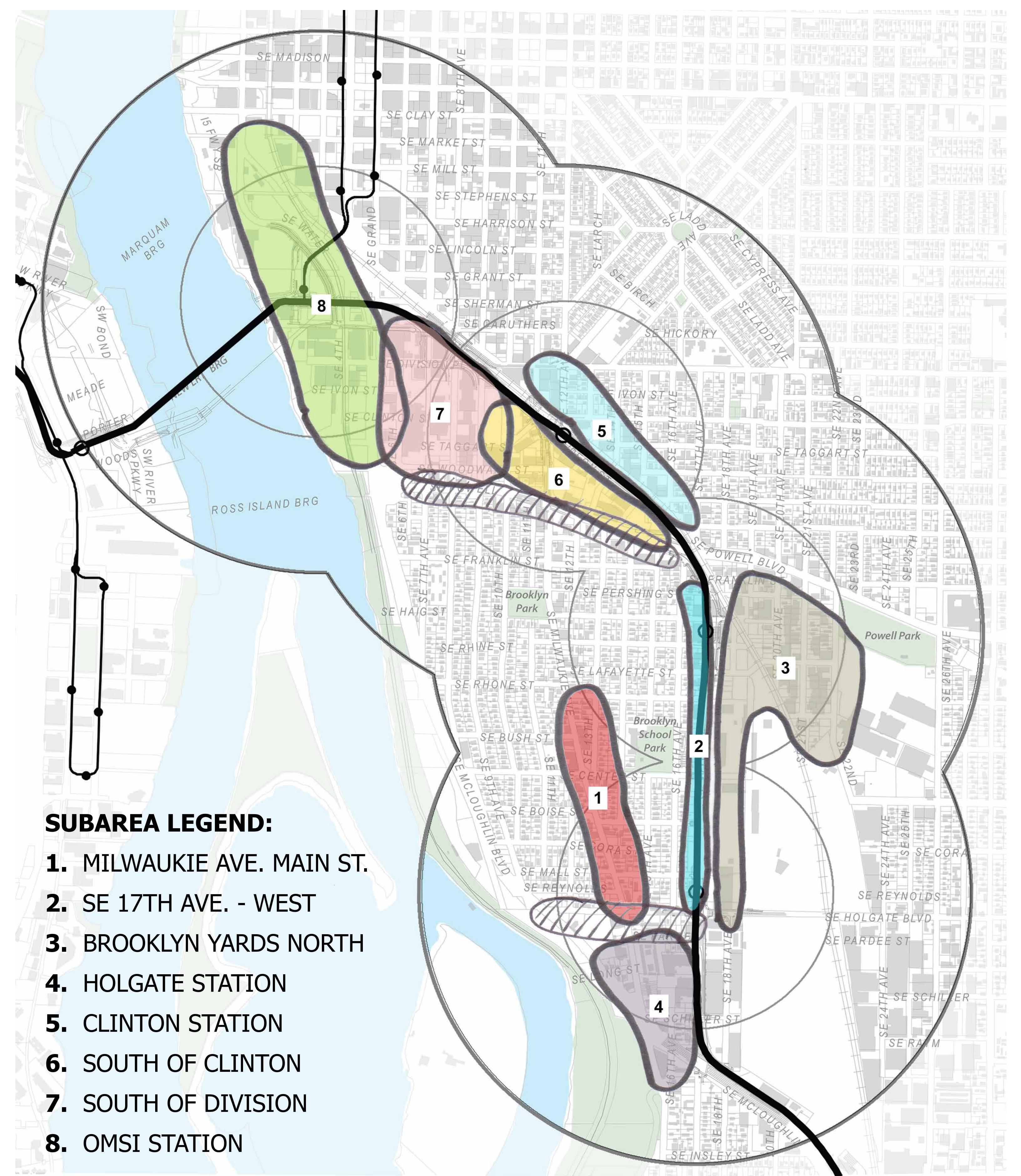


# **COMMON THEMES** CHARRETTE SUMMARY DIAGRAMS



### SUBAREAS CHARRETTE SUMMARY DIAGRAMS



SE POWELL BLVD

0

Ш S

#### **Rhine and Holgate Station Areas:**

Low to moderate degree of change with new development focused on the edges of the residential neighborhood

Local destinations that serve the Brooklyn neighborhood and employment areas

Improve the pedestrian environment along key corridors including Milwaukie, Holgate, Powell and McLoughlin. Other key connections desired are to the river and over the Brooklyn Yards. SE CLINTON S Preserve neighborhood character and explore options to integrate and/or mitigate new development on the west side of 17th.



#### Important intersection: increase visibility and safety



#### Area of traffic calming







Enhance Milwaukie as Brooklyn's main street

Extend commercial focus of Milwaukie





Opportun<mark>ity t</mark>o focus on the river

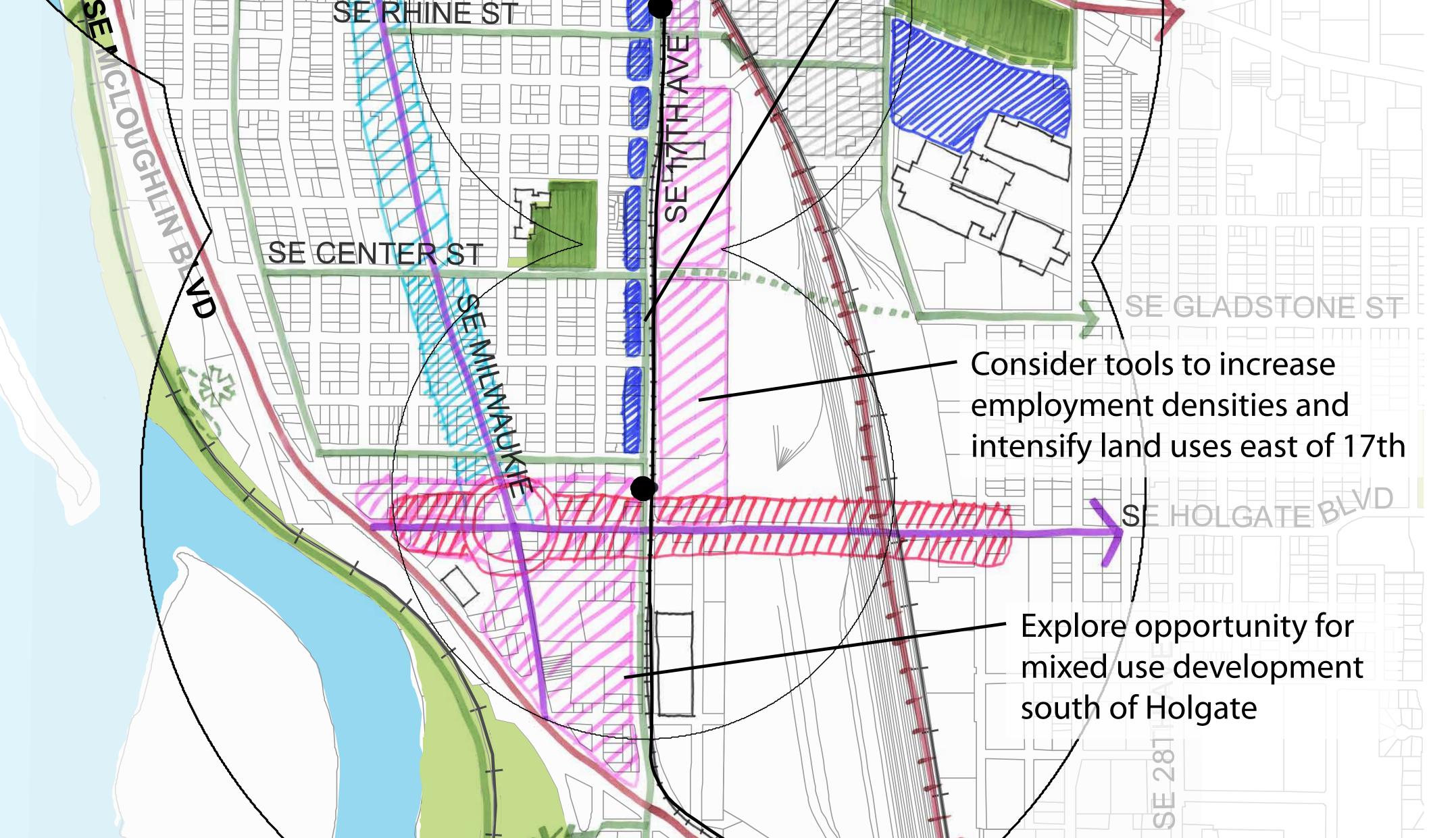
A MAX light rail



Union Pacific Railroad

Major vehicular/freight street

Key local connection





### **RHINE/HOLGATE STATION AREAS** CHARRETTE SUMMARY DIAGRAMS

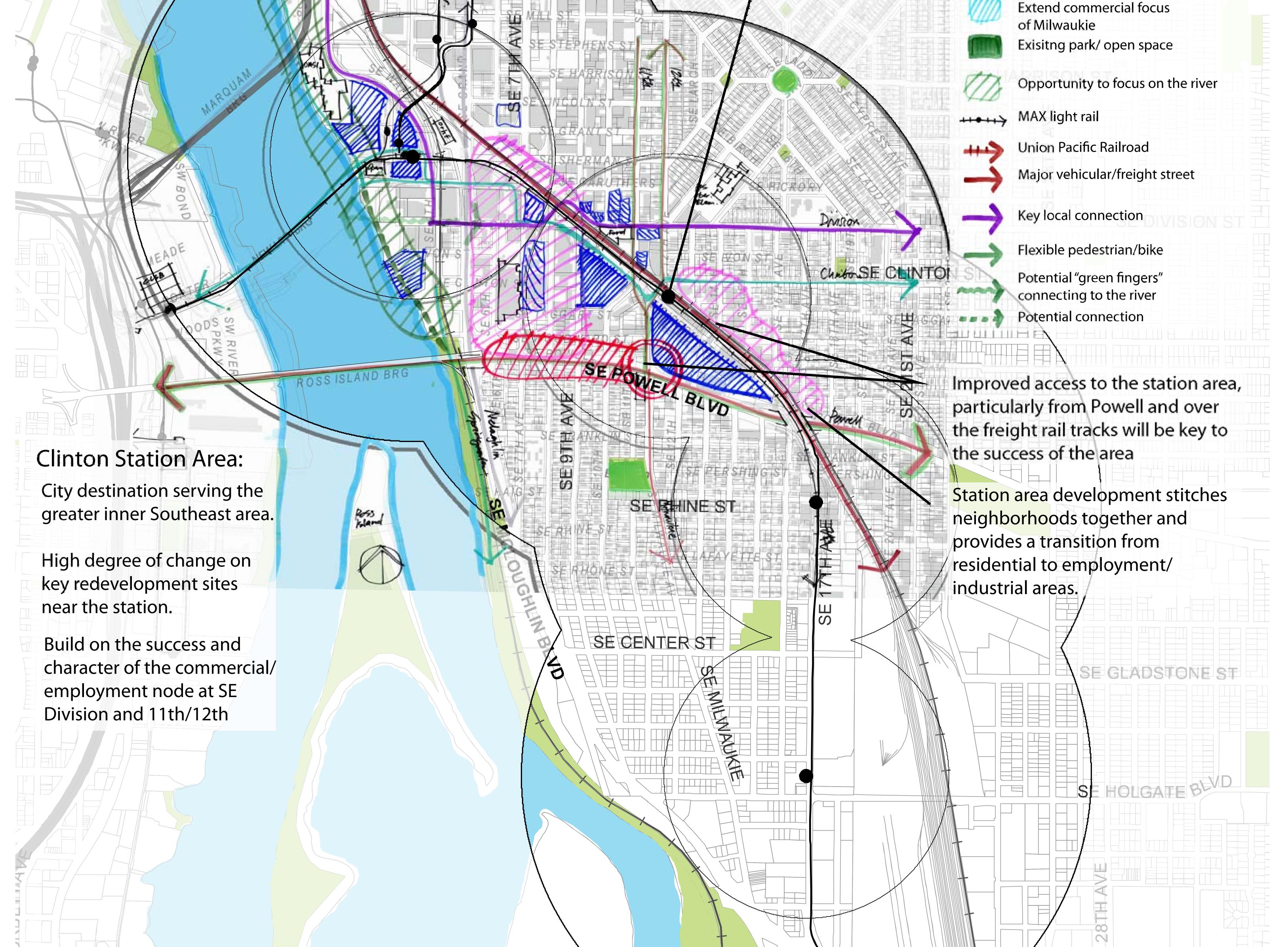
### **OMSI Station Area:**

**Regional destination and** transit hub with significant new development

Highest degree of change in both mix of uses and scale of development

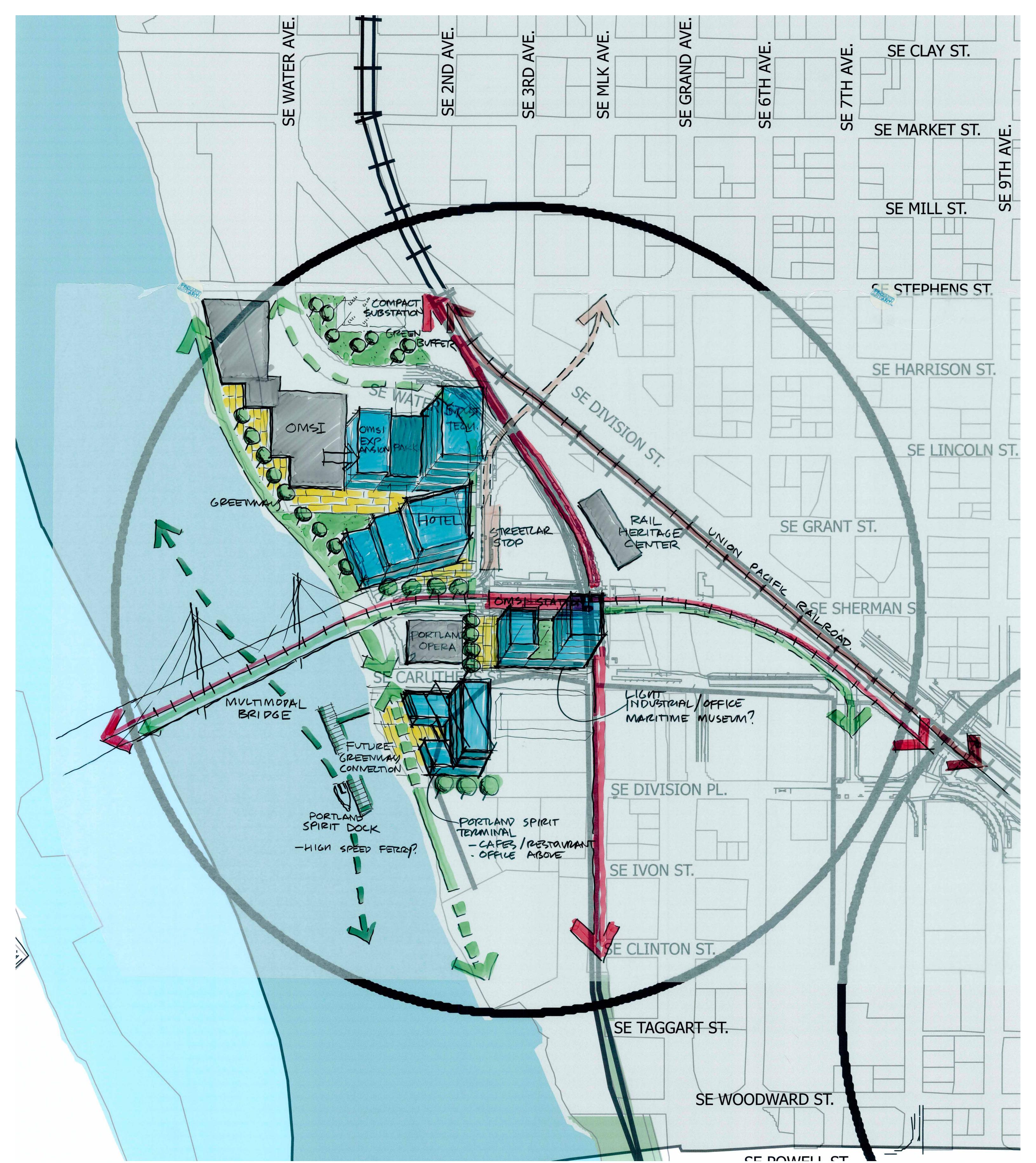
Vibrant waterfront district with improved access and amenities along the river, connection to westside

	SE MORRISON ST	
		BELMONTST
	Opportunity for mixed use at	Important intersection: increase visibility and safety
	immediate station area.	Area of traffic calming
	Broader area west of station should focus on employment,	Potential redevelopment area
	especially small business and	Key redevelopment area
THE REPORT OF SECRATST	creative jobs.	Industrial employment opportunity
SECLAY ST		Enhance Milwaukie as Brooklyn's main street

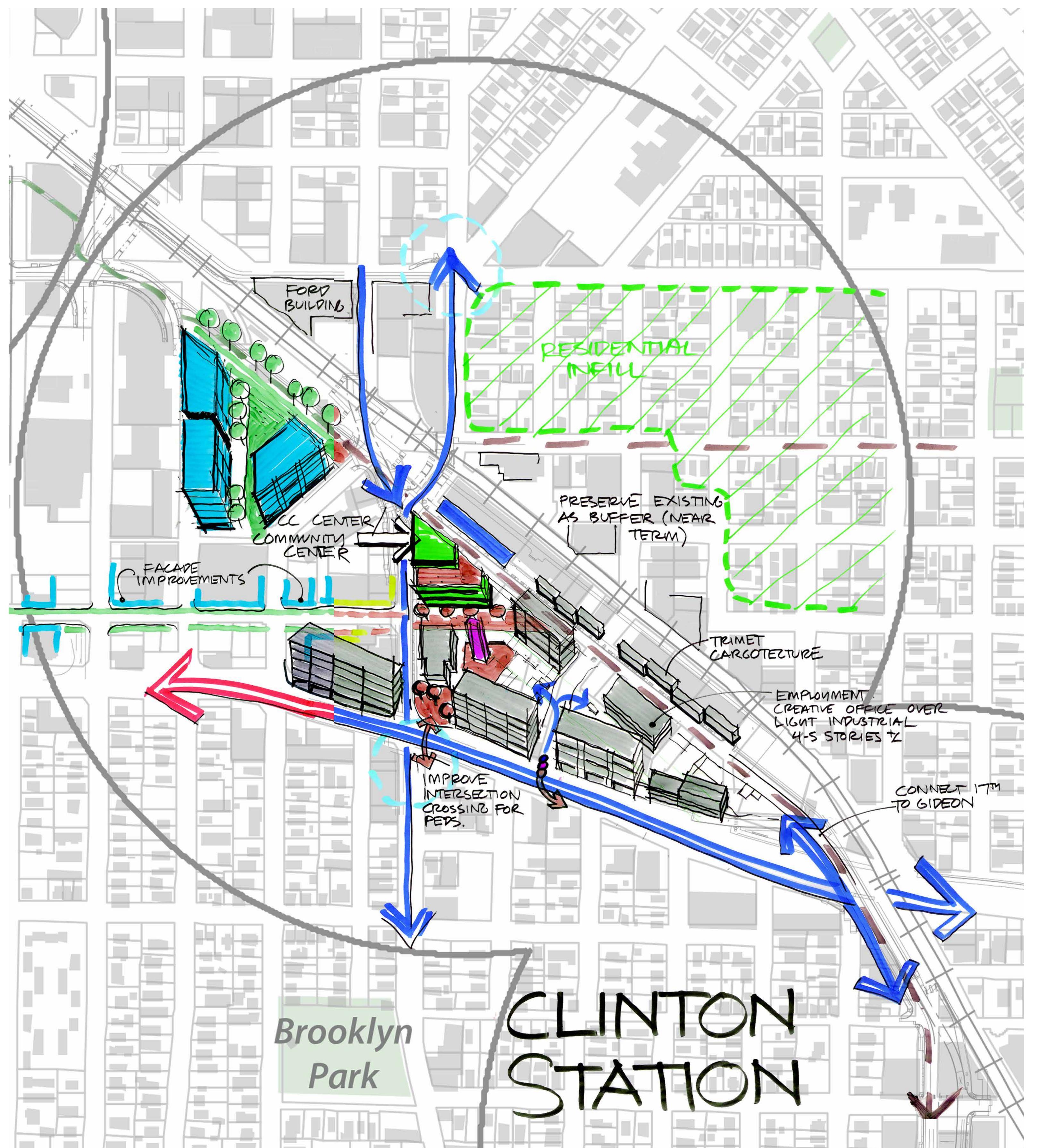




# **OMSI/CLINTON STATION AREAS** CHARRETTE SUMMARY DIAGRAMS

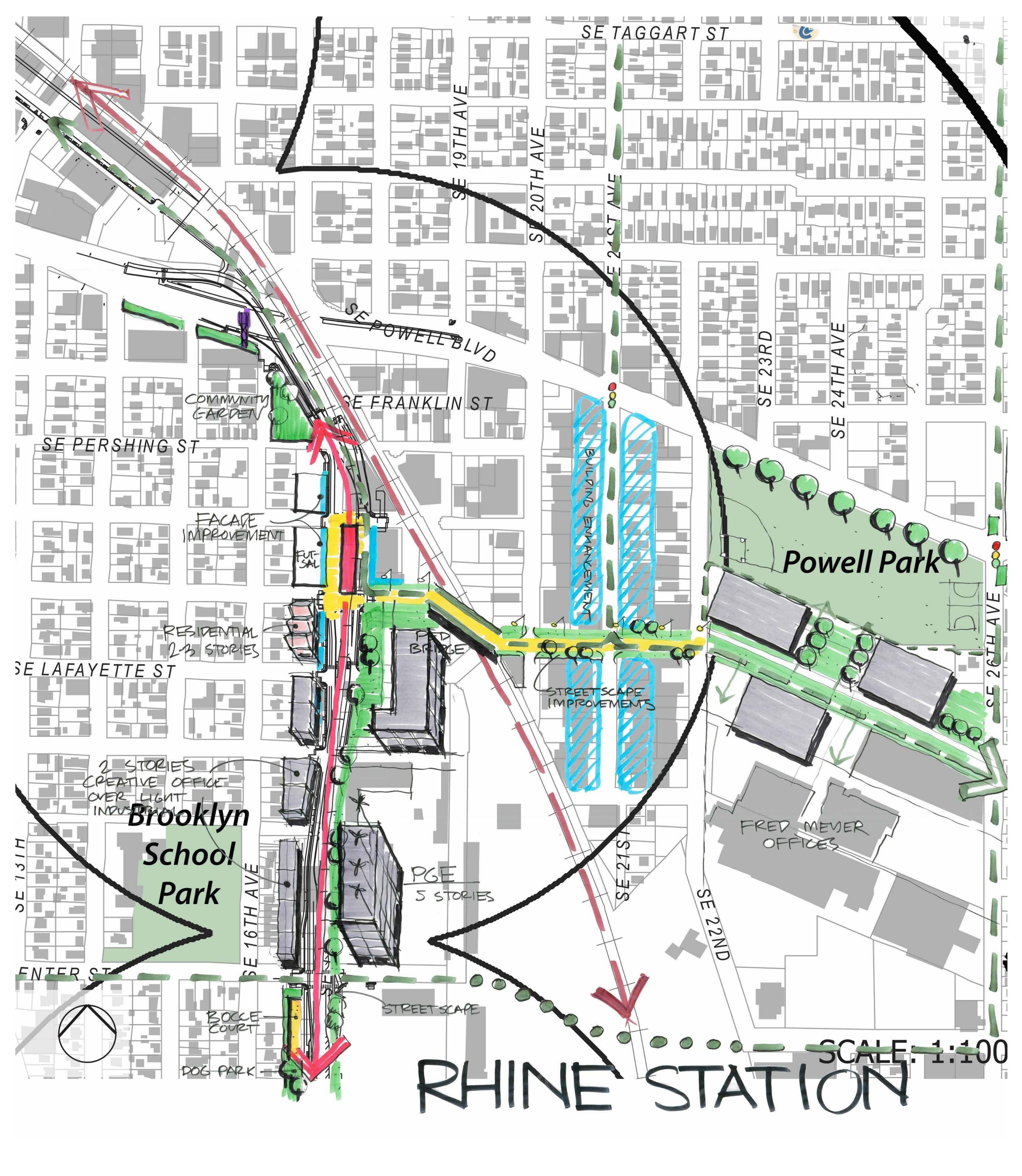


# **OMSI STATION** CHARRETTE SUMMARY DIAGRAMS

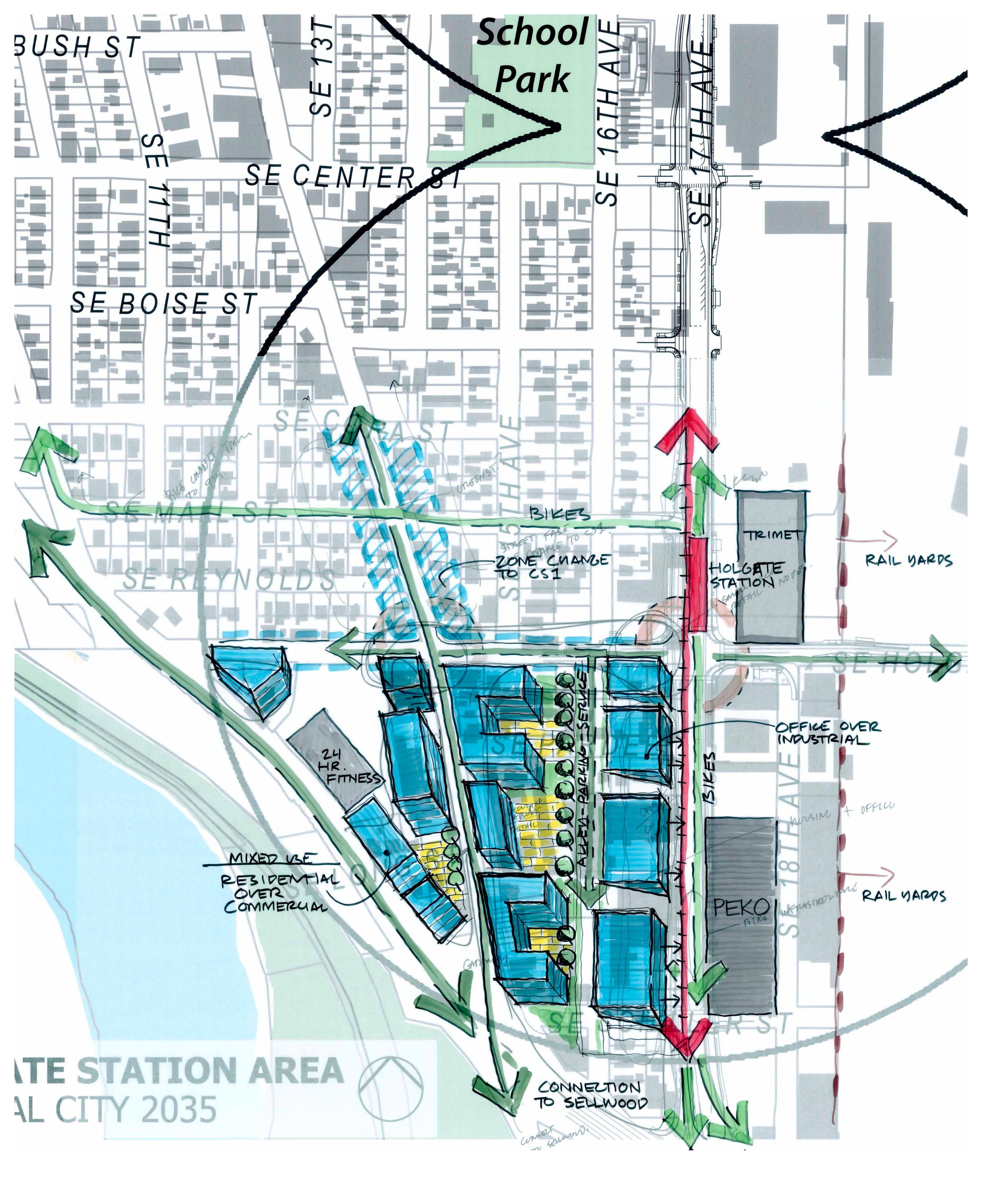




# **CLINTON STATION** CHARRETTE SUMMARY DIAGRAMS



# **RHINE STATION** CHARRETTE SUMMARY DIAGRAMS



# HOLGATE STATION CHARRETTE SUMMARY DIAGRAMS